

Changing mindsets to improve water quality:

A new approach for RBMP 2018-2021

Ruth Hennessy

Catchments Manager, Local Authority Waters
Programme

Teagasc: Catchment Science ConferenceWhites Hotel, Wexford

5 - 7 November 2019





Overview

Improving Water Quality – Initiatives:

- What's driving the LA Waters Programme?
- Who are we and what are we doing?
- Water Framework Directive and River Basin Management Planning

Local Catchment Assessments – the steps?

- Desk-study
- Community Information Meeting
- Catchment surveys
- Analysis of results & determination of referrals
- Delivery of Action Plan





F



vibrant communities | catchment assessment | healthy water

Expected Outcomes Urban waste-water treatment projects progressed Invested to reduce water leakage by 61million m3 €73m per annum. Reduce leakage from 45% - 38% Sustainability advisors in place to deliver the Agricultural Sustainability Support and Advisory Programme Technical personnel deployed to regionally-based Local Authorities Water Support and Advisory Teams Farmers will receive sustainability advice under 23,000 the Dairy Sustainability Initiative and the Agricultural Sustainability Support and Advisory Programme Inspections under the National Inspection Plan for 4.000 **Domestic Waste Water Treatment Systems** Water abstractions registered and an 3.000+authorisation system implemented Guidance for planning authorities on physical planning and the Water Framework Directive Water bodies to achieve general water quality improvements Water bodies to experience improved water quality status

RBMP 2018-2021







Comhairle Contae Ros Comáin Roscommon County Council

Sample of the **Implementing Bodies**







An Roinn Tithíochta, Pleanála, Pobail agus Rialtais Áitiúil Department of Housing, Planning, Community and Local Government













Agriculture, Fisheries and Food



















vibrant communities | catchment assessment | healthy waters







Donegal Town



Expected Outcomes

255 Urban waste-water treatment projects progressed

€73m Invested to reduce water leakage by 61million m² per annum. Reduce leakage from 45% - 38%

30 Sustainability advisors in place to deliver the Agricultural Sustainability Support and Advisory Programme

Technical personnel deployed to regionally-based Local Authorities Water Support and Advisory Teams

23,000 Farmers will receive sustainability advice under the Dairy Sustainability Initiative and the Agricultural Sustainability Support and Advisory Programme

4,000 Inspections under the National Inspection Plan for Domestic Waste Water Treatment Systems

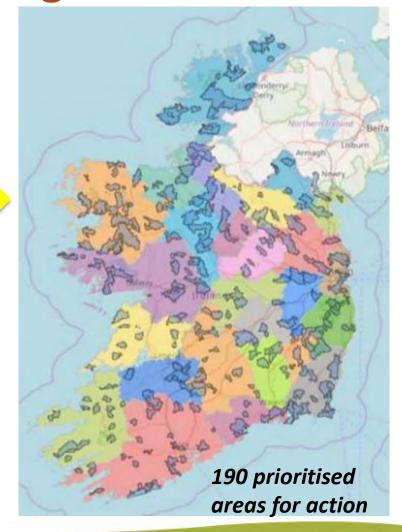
3,000+ Water abstractions registered and an authorisation system implemented

Guidance for planning authorities on physical planning and the Water Framework Directive

Water bodies to achieve general water quality improvements

Water bodies to experience improved water quality status

RBMP 2018-2021: Target Resources





Initial Characterisation & Prioritisation

- 190 prioritised areas for action
 - 726 water bodies

• 359: Agriculture a significant pressure

• 134: Agriculture the only significant pressure



What do our assessments look like?



Reporting

WFD App Area for Action Report Priority Areas for Action

Desk Study

Water Quality Local projects Engagement activity

Measures

Agreement Resources Timeline Local Catchment
Assessment
Process

Conceptual understanding

Identify cause of Significant pressures

Field Investigations

Kick sampling WQ sampling Stream walks Communications

Public Meeting Radio/ Newspaper interviews



Desk Top Assessment

St. Clerans Stream **Priority Area for Action** (AFA0167)

Cormac Mc Conigley

Western Team



Desk top study

- Receptor information and assessment
- Significant pressures
- Pathway information and analysis
- Identification of data gaps



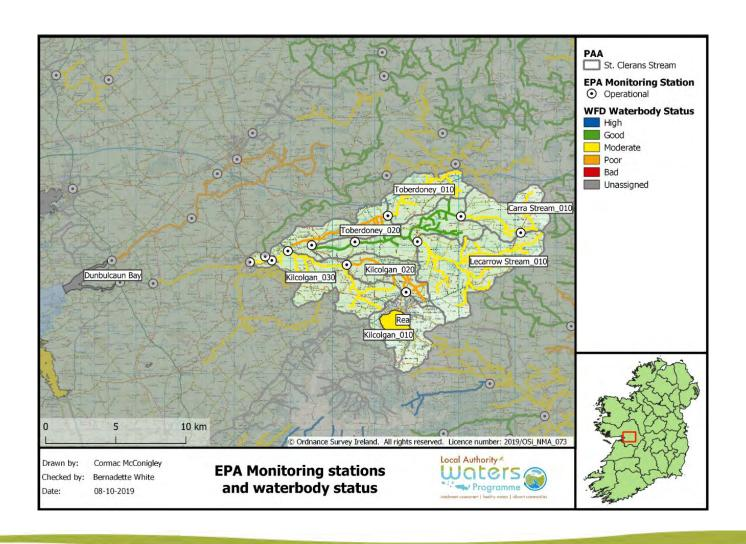
PAA summary

Water Body Name	Water Body Code	Water Body Type	Risk	High status objective	Ecological Status			Biological Status	Pressure	Pressure Subcategory	Sig.
					09	12	15	18	Category	Tressure subsuregory	Pressure
Dunbulcaun Bay	IE_WE_160_0800	TWB	Not AR	No	U	U	U		-	-	-
Rea	IE_WE_29_194	Lake	AR	No	G	G	М		DWWT	Discharge	Yes
Carra Stream_010	IE_WE_29C031000	River	AR	No	М	M	М	Р	Hymo	Channelisation	Yes
Carra Stream_020	IE_WE_29C032000	River	Not AR	No	G	G	G	G	-	-	-
Kilcolgan_010	IE_WE_29K010100	River	AR	No	U	U	U	U	Atmospheric	Atmospheric	No
									UWWT	CSO	Yes
									DWWT	Discharge	Yes
									Urban Run-off	Diffuse Sources Run-Off	Yes
Kilcolgan_020	IE_WE_29K010200	River	AR	No	М	Р	Р	Р	UWWT	PE of 2k to 10k	Yes
Kilcolgan_030	IE_WE_29K010400	River	AR	No	O	G	М	В	Agriculture	Pasture	No
									UWWT	PE of 2k to 10k	Yes
									Hymo	Channelisation	Yes
Lecarrow Stream_010	IE_WE_29L010600	River	AR	No	G	G	М	G	Hymo	Channelisation	Yes
									Agriculture	Pasture	Yes
Toberdoney_010	IE_WE_29T010300	River	AR	No	Р	G	М	M	Agriculture	Pasture	Yes
Toberdoney_020	IE_WE_29T010700	River	AR	No	G	G	Р		DWWT	Discharge	Yes
								М	Hymo	Channelisation	No
									Forestry	Forestry	No
									Agriculture	Pasture	Yes

(AR= At Risk, G=Good, M= Moderate, P= Poor, U= Unassigned, DWWT= Domestic Waste Water Treatment, Hymo= Hydromorphological, UWWT= Urban Waste Water Treatment, PE= Population Equivalent)

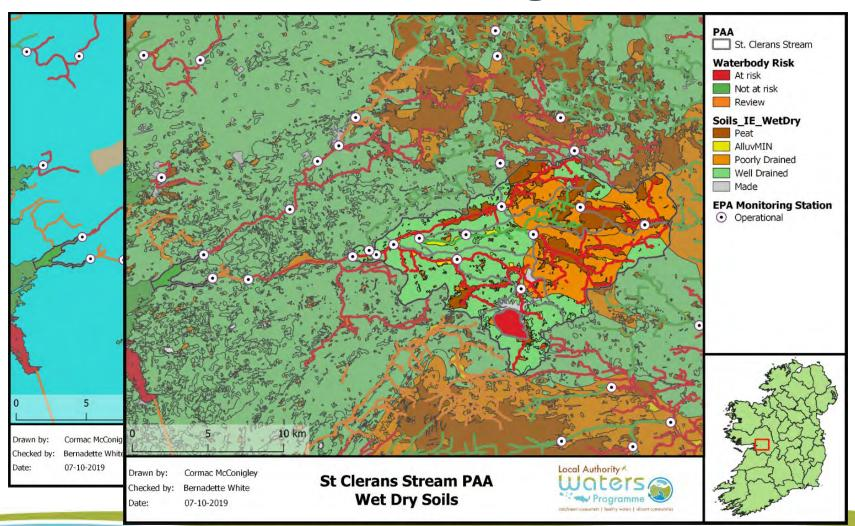


Defining the catchment






Conceptual modelling – understanding water flow





Community Information Meeting



Galway County Council



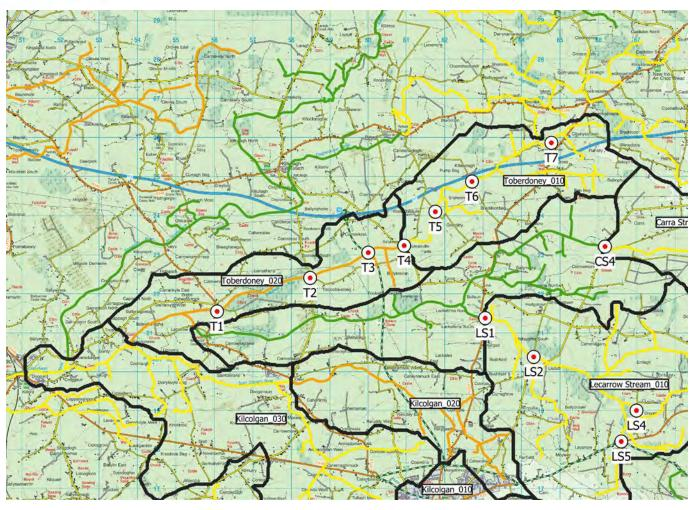
ASSAP Farmer Meetings

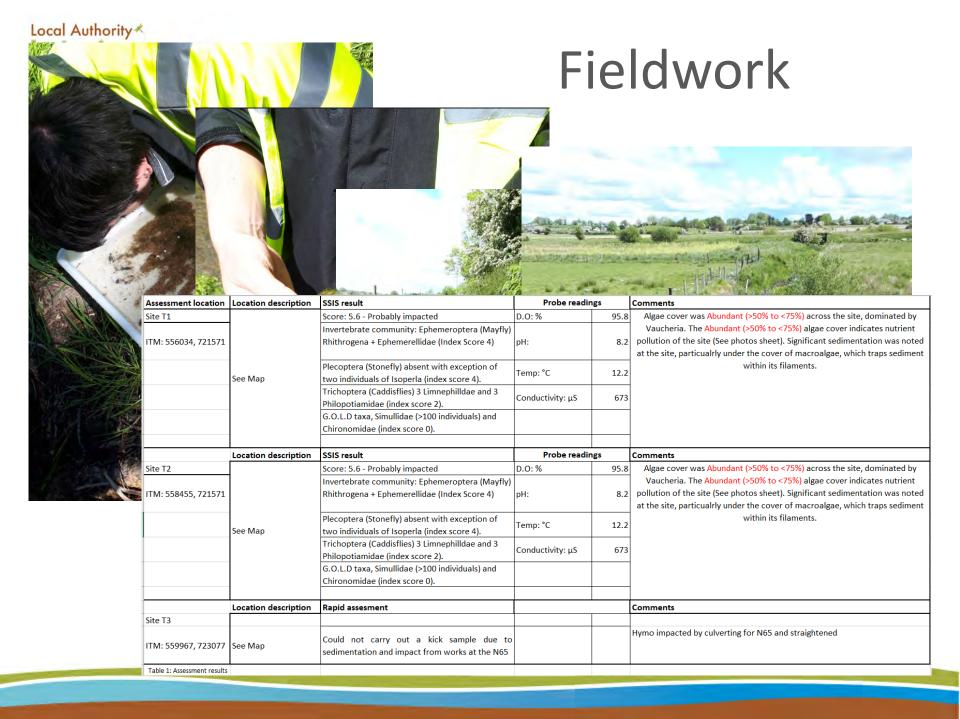


- Farmers only meetings (following-on from public meetings)
- Presentation from Teagasc Advisors and Catchment Assessment Team
- Explanation of surveys & overall programme including equipment & mapping on display



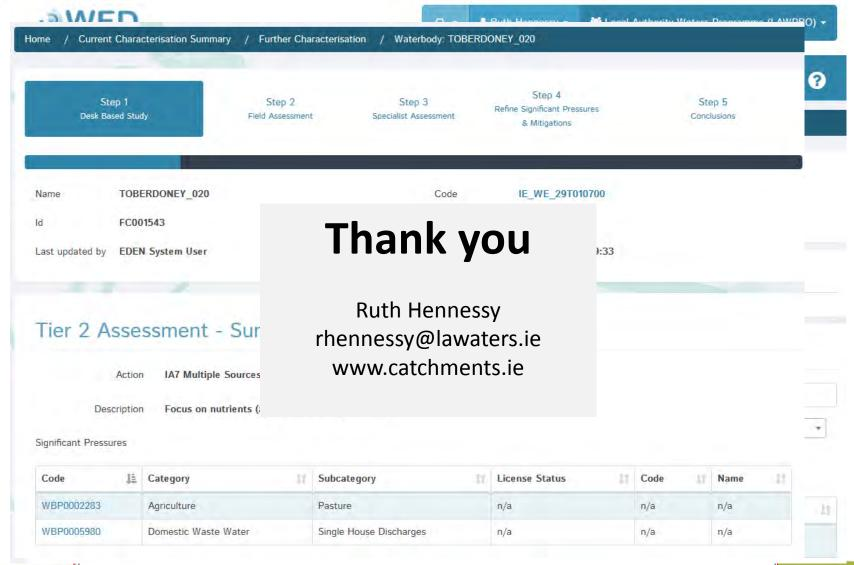
Fieldwork Planning







Referrals to Implementing Bodies = Action Plans



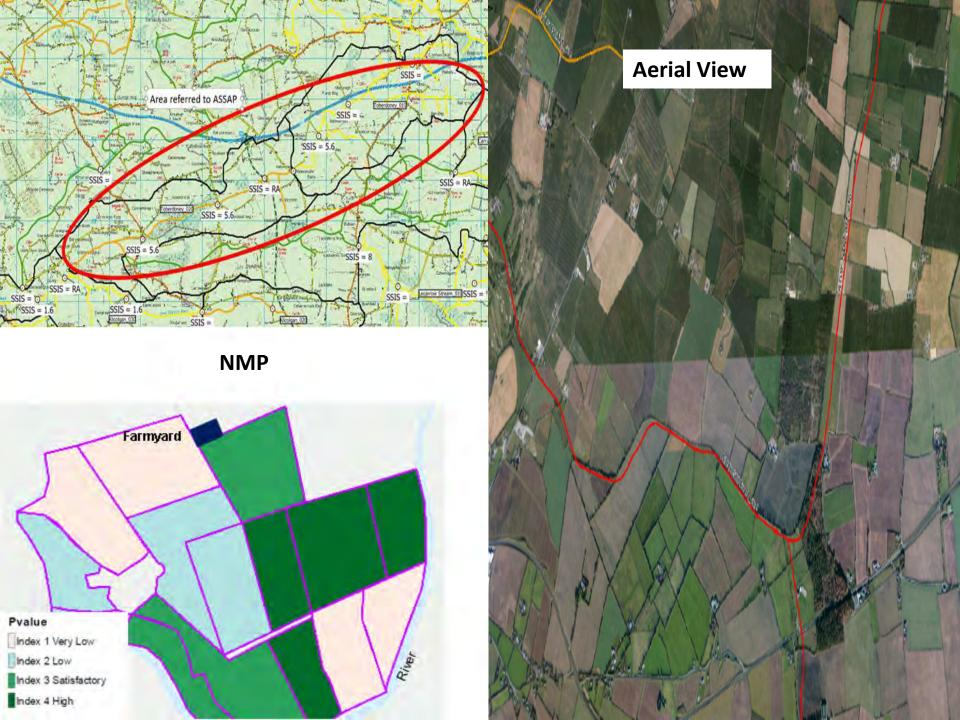
Catchment Science Conference November 2019



Changing mindsets to improve water quality

Ivan Kelly, ASSAP Advisor



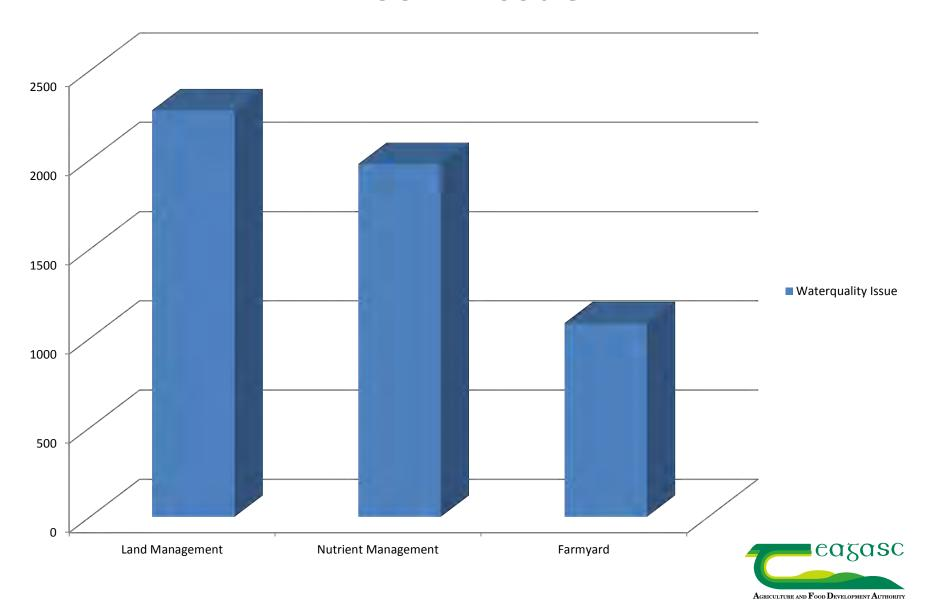


Farmer Readiness Assessment





ASSAP Issue




Critical Source Area's

- Heavy clay soil
- Slopes from other fields into this area
- Prone to occasional flooding









ASSAP Farmyard Management Advice

Clean Water Controls

- Drainpipes & Guttering
- Diversion Manholes

Minimise Point Sources of Nutrient Loss by:

Cattle Housing

- Adequate Slurry Storage
- Adequate FYM Storage
- Collection of Seepage



Yards

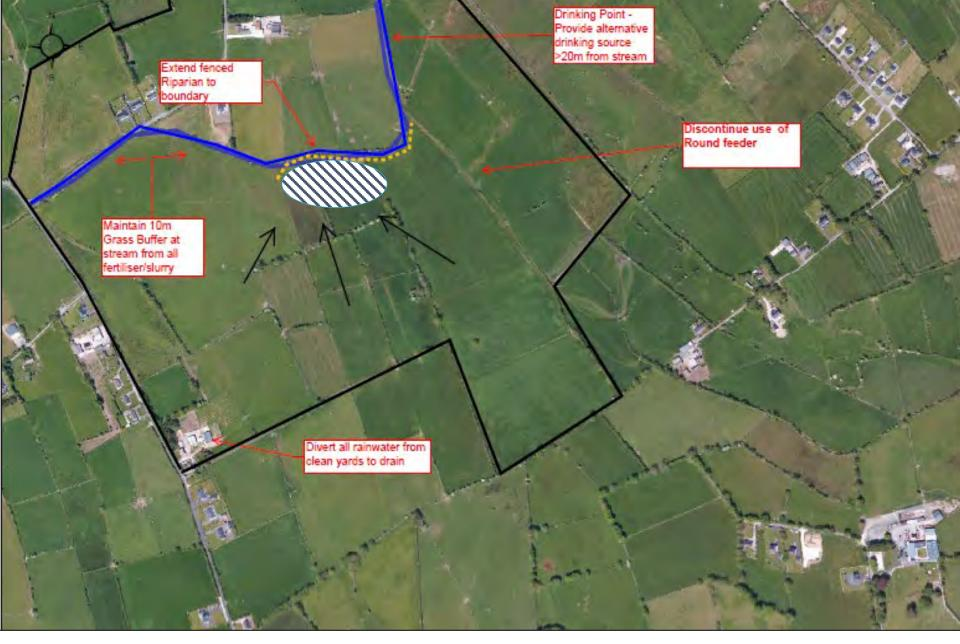
- Minimise soiled water areas
- Adequate collection of soiled water
- Wash down areas
- Concrete Surface Soundness

Silage Pits

- Adequate Effluent Collection
- Minimise Silage Waste

Milking Facilities

- Soiled Water Management
- Dairy Washings Storage
- Chemical/ Detergents use







	Mellows Campus Athenry Co Galway				
	Athenry	Auto	fit		
	Co Galway	71010			
	Tel: 091 845200				
AGRICULTURE AND FOO	DEVELOPMENT AUTHORITY				
Dear Joe					
Thank you for taking	g the time to meet with me on my recent visit to your farm. Based on our discussion I include a				
,	ions as agreed with you on the day. Please do not hesitate to contact me about any of the issues				
This is not a comp improvement in th	elete list of issues on the farm but addresses the most important actions for water quality e catchment				
TI 0: 0!					
_	atchment has been characterised by the Catchments assessment team				
	sure identified by the EPA during initial characterisation was Agriculture (sub category Pasture) te Water (Nutrient Pollution). The main pathways for pollutants are overland in the peaty area and				
	ell drained sections.phosphorous and sediment are the significant issues, efforts should focus on				
	nsport of phosphorous and sediment provide high risk.				
	at you undertake the following actions to reduce losses from your farm				
Issue	Implementation Advice	 I Status	<u></u> Visit	Progress	
P Loss Through Overland Flow	In field grass buffers are essential in all fields containing open drains and streams. Riparian margin and vegetation also provide additional protection to nutrient loss to waterbody. Extend current Riperian margin to south East boundary.	1 Agreed		1 Commence	ed
Sediment Loss	Discontinue practice of feeding cattle at round feeder beside drain during winter. Consider housing or alternative arrangements for this group of stock.	1 Agreed		1 Not Starte	d
Drinking Points & Stream Fencing	Fence off drinking point at stream and provide alternative drinking source for livestock at least 20m from stream.	2 Not Agreed		1 Not Procee	eding
Identify and Mange	Avoid slurry spreading and fertliser during or before wet weather. Delay spreading until weather/ground is	1 Agreed		1 Ongoing	
Critical Source Areas	suitable and grass growth is occuring to maximise uptake of nutrients. Maintain minimum of 10m buffer when spreading fertiliser on sloped fields. No slurry to be applied to hill field (CSA on Map).				
V					
Yours sincerely					
Ivan kelly					
email	ivan.kelly@teagasc.ie				
Phone	087 9690610				



Summary

Positive action and resource management

Voluntary, targeted & effective mitigation measures

Key to success - Implement and maintain practice change









